

#### India Meteorological Department (Ministry of Earth Sciences)

#### BULLETIN NUMBER: 22 (BOB/07/2021)

TIME OF ISSUE: 0150 HOURS IST

DATED: 06.12.2021

FROM: INDIA METEOROLOGICAL DEPARTMENT (FAX NO. 24643965/24699216/24623220)

TO: CONTROL ROOM, NDM, MINISTRY OF HOME AFFAIRS (FAX.NO. 23093750) CONTROL ROOM NDMA (FAX.NO. 26701729) CABINET SECRETARIAT (FAX.NO.23012284, 23018638) PS TO HON'BLE MINISTER FOR S & T AND EARTH SCIENCES (FAX NO.23316745) SECRETARY, MOES, (FAX NO. 24629777) H.Q. (INTEGRATED DEFENCE STAFF AND CDS) (FAX NO. 23005137/23005147) **DIRECTOR GENERAL, DOORDARSHAN (23385843)** DIRECTOR GENERAL, AIR (23421105, 23421219) PIB MOES (FAX NO. 23389042) UNI (FAX NO. 23355841) D.G. NATIONAL DISASTER RESPONSE FORCE (NDRF) (FAX NO. 26105912, 2436 3260) DIRECTOR, PUNCTUALITY, INDIAN RAILWAYS (FAX NO. 23388503) CHIEF SECRETARY, ANDAMAN & NICOBAR ISLANDS (FAX NO. 03192-232656) CHIEF SECRETARY, ANDHRA PRADESH (FAX NO. 0863-2441029, 08645-246600) CHIEF SECRETARY, GOVT. OF ODISHA (FAX NO. 0674 -2536660) CHIEF SECRETARY, GOVT. OF WEST BENGAL (FAX NO. 033-22144328) CHIEF SECRETARY, TAMIL NADU (FAX NO 044-25672304) CHIEF SECRETARY, PUDUCHERRY (FAX NO 0413-2334145) CHIEF SECRETARY, ASSAM (FAX NO. 0361-2260900) CHIEF SECRETARY, MEGHALAYA (FAX NO 0364-2225978) CHIEF SECRETARY, MIZORAM (FAX NO 0389-2322745) CHIEF SECRETARY, TRIPURA (FAX NO 0381-2414013)

# Sub: Depression (remnant of Cyclonic Storm 'JAWAD') over northwest Bay of Bengal near north Odisha coast

The **Depression (remnant of Cyclonic Storm 'JAWAD')** over **northwest Bay of Bengal near north Odisha coast** moved northeastwards with a speed of 10 kmph during past 06 hours, and lay centered at 2330 hrs IST of 05<sup>th</sup> December 2021, over northwest Bay of Bengal close to north Odisha coast near Lat. 20.6°N and Long. 87.3°E, about 70 km eastnortheast of Paradip (Odisha), 65 km east-southeast of Chandbali (Odisha) and 140 southsouthwest of Digha(West Bengal)

It is likely to move northeastwards, towards West Bengal coast and weaken into a well marked low pressure area during next 06 hours.

Date/Time(IST)	Position (Lat. <sup>0</sup> N/ long. <sup>0</sup> E)	Maximum sustained surface wind speed (Kmph)	Category of cyclonic disturbance
05.12.21/2330	20.6/87.3	40-50 gusting to 60	Depression
06.12.21/0530	21.1/87.8	30-40 gusting to 50	Well Marked Low

Forecast track and intensity are given in the following table:

#### Warnings:

#### (i) Rainfall (warning graphics enclosed)

**6<sup>th</sup> Dec.:** Light to moderate rainfall at many places with **heavy rainfall at isolated places** likely over Gangetic West Bengal, south Assam & Meghalaya, Mizoram and Tripura.

## (ii) Wind warning

Squally wind speed reaching 40-50 kmph gusting to 60 kmph will prevail over northwest Bay
of Bengal and along & off north Odisha & West Bengal coasts and adjoining Bangladesh
coasts during next 06 hours. Thereafter, it would gradually decrease becoming 30-40 kmph
gusting to 50 kmph over north Bay of Bengal off West Bengal-Bangladesh coasts during the
subsequent 06 hours.

#### (iii) Sea condition

Rough to very rough Sea conditions likely to prevail over northwest Bay of Bengal and along & off north Odisha & West Bengal and adjoining Bangladesh coasts during next 06 hours.

#### (iv) Fishermen Warning (warning graphics enclosed)

Fishermen are advised not to venture over northwest Bay of Bengal and along & off north Odisha & West Bengal coasts during next 06 hours.

### (v) Action Suggested

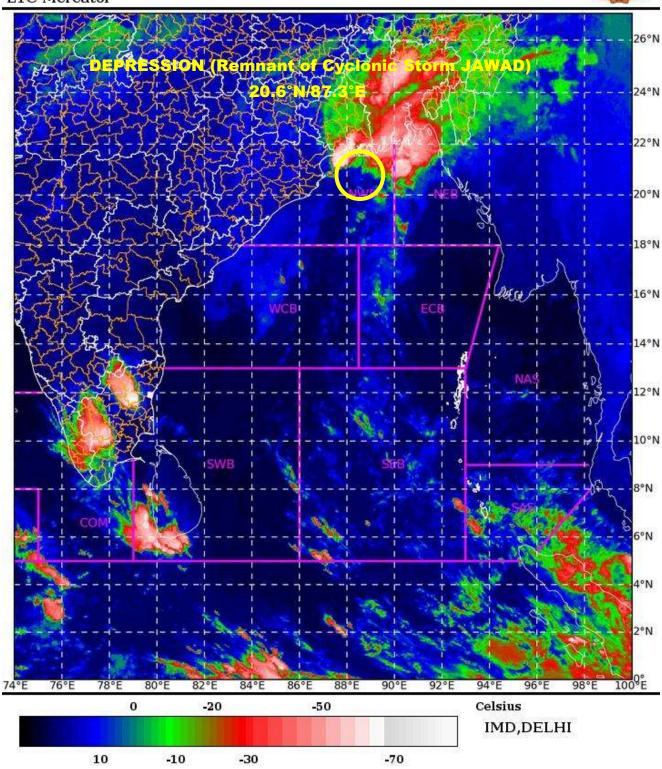
- Fishermen are advised not to venture into northwest Bay of Bengal, along & off Odisha-West Bengal coasts till 6<sup>th</sup> December morning.
- Check for traffic congestion on your route due to heavy rain before leaving for your destination.
- > Follow any traffic advisories that are issued in this regard.
- > Avoid going to areas that face the water logging problems often.
- Stay in safe places.

Next Bulletin will be issued at 0830 hrs IST of today, the 06<sup>th</sup> December 2021.

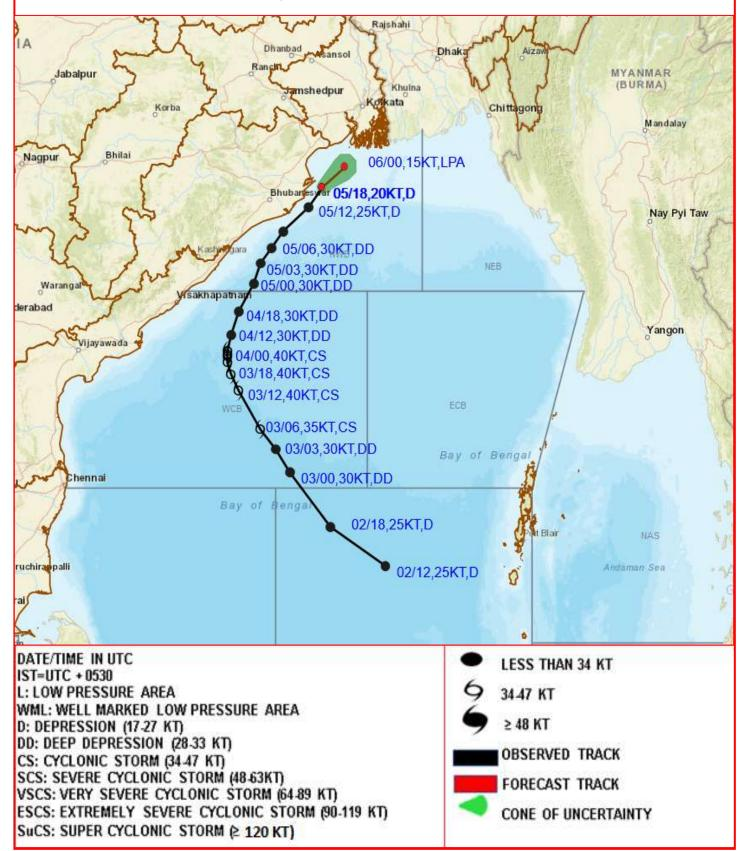
(Shashi Kant) Scientist-C, RSMC, New Delhi

Copy to: ACWC Kolkata/ CWC Vishakhapatnam/CWC Bhubaneswar/RMC Guwahati LEGEND: Heavy Rainfall: 64.5 to 115.5mm, Very Heavy Rainfall: 115.6 to 204.4mm Most Places: more than 76% of total stations, Isolated Places: Less than 25% of total stations SAT : INSAT-3DR IMG IMG\_TIR1\_TEMP 10.8 um L1C Mercator 05-12-2021/(1915 to 1942) GMT 06-12-2021/(0045 to 0112) IST

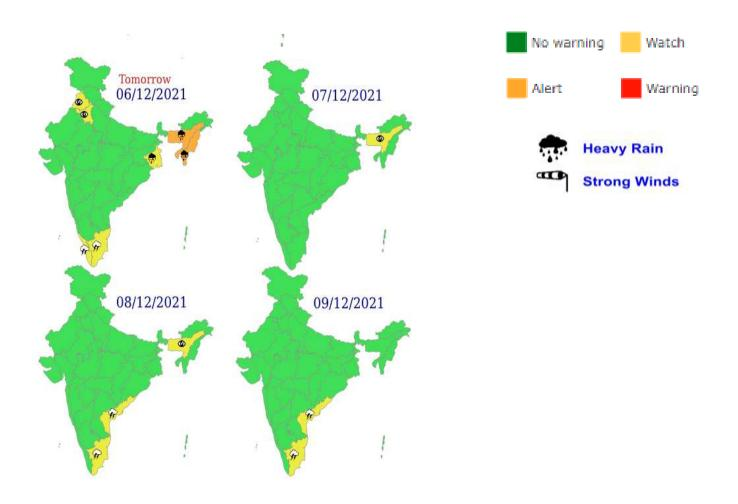




OBSERVED AND FORECAST TRACK ALONGWITH CONE OF UNCERTAINTY OF DEPRESSION (REMANANT OF CYCLONIC STORM 'JAWAD') OVER NORTHWEST BAY OF BENGAL NEAR NORTH ODISHA COAST BASED ON 1800 UTC OF 5<sup>th</sup> DECEMBER, 2021

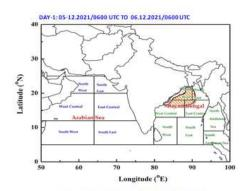


# Meteorological Sub-division-wise Multi- hazard weather warning map for next 5 days

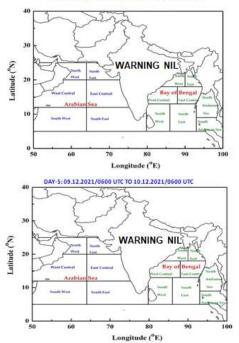


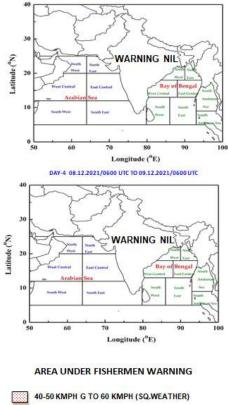
## **Fishermen Warning Graphics**

#### INDIA METEOROLOGICAL DEPARTMENT FISHERMAN WARNING FOR BAY OF BENGAL AND ARABIAN SEA



DAY-3-:07.12.2021/0600 UTC TO 08.12.2021/0600 UTC





DAY-2:06.12.2021/0600 UTC TO 07.12.2021'/0600 UTC

